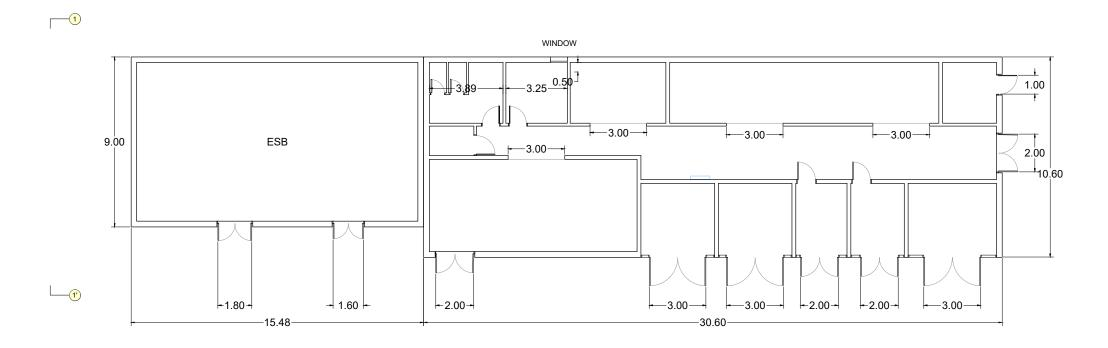
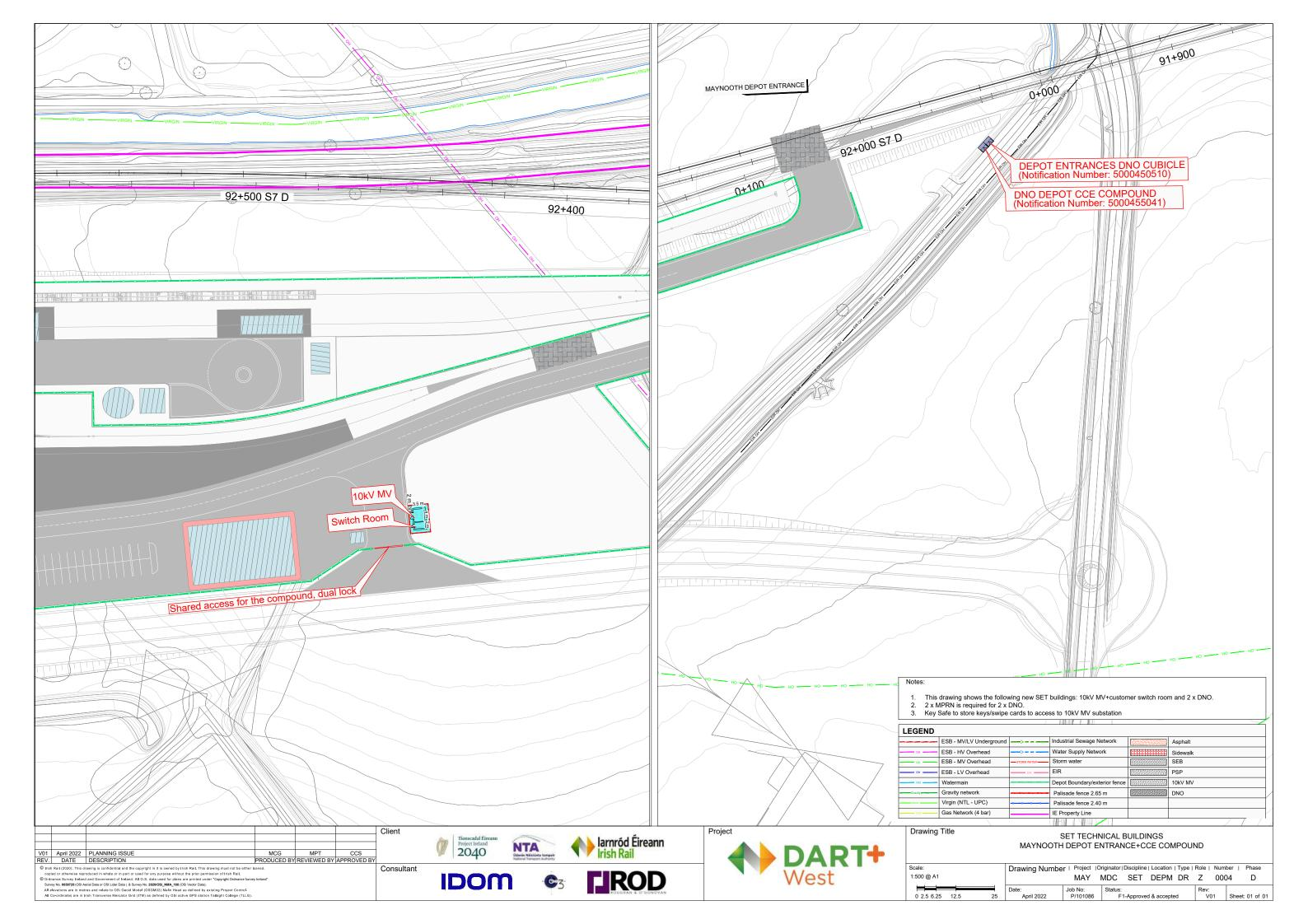


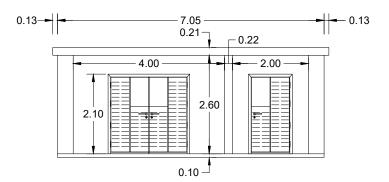
FRONT VIEW VIEW 1-1'



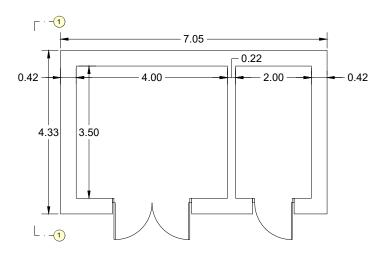
PLAN VIEW

V01 April 2022 PLANNING ISSUE MCG MPT REV. DATE DESCRIPTION PRODUCED BY REVIEWED BY	CCS APPROVED BY	Tionscadal Éireann Project Ireland 2040	NTA Sarás Málsiúnta lompair extrel l'alement Authority	larnród Éireann Irish Rail	Project DART+	Drawing Title	SET TECHNICAL BUILDINGS DEPOT BUILDINGS DETAIL
© Irish Rail (2020). This drawing is confidential and the copyright in it is owned by Irish Rail. This drawing must not be either loaned, copied or otherwise reproduced in whole or in part or used for any purpose without the prior permission of Irish Rail.  © Ordinance Survey Ireland and Government of Irishna, All D.S. satis used for plass are priviled unser "Copyright Ordinance Survey Ireland"  Survey No. 089720 (03) Aresis Date or OSI Lider Data) & Survey No. 02000S, NMA, 180 (05) Vector Data).  All elevations are in metres and relate to OSI Geoid Mortel (OSGMO2) Mails in Head as defined by existing Project Control.  All Co-ordinates are in this Transverse Microstor Grid (ITM) as obtained by OSI active OFS station Tallaght Collage (TLLG).	Consultant	IDOM	<b>©</b> 3	LROD ROHGHAN & O'DDRIGVAN	West	Scale: 1/200@ A3	Drawing Number   Project   Originator   Discipline   Location   Type   Role   Number   Phase

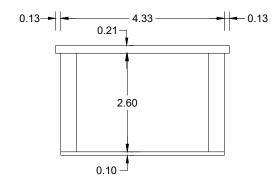




FRONT VIEW



PLANT VIEW



VIEW 1'-1'

10KV MV & SWITCH ROOM BUILDING

						Cli
V01	April 2022	PLANNING ISSUE	MCG	MPT	ccs	
REV.	DATE	DESCRIPTION	PRODUCED BY	REVIEWED BY	APPROVED BY	

NEV. DATE | DESCRIPTION

(9 Inish Rall (2020). This drawing is confidential and the copyright in it is owned by frish Rall. This drawing must not be either foamed, copied or otherwise reproduced in whole or in part or used for any purpose without the prior partnission of Irish Rall.

(9 Ordnance Stury Irished and Government of Irishand, 10.5. data used or plans are printed under "Copyright Ordnance Survey Ireland"

Survey No. 0939726 (OSI Areia Date or OSI Lider Data). 8 Survey No. 20200S, INAL, 180 (OSI Vector Data).

All elevations are in meres and retails to DSI Good folder (IOSMOZ). Sulfied Head as defined by existing Project Control.

All Co-ordinates are in Irish Transverse Mercator Grid (ITM) as defined by OSI active GPS station Tallaght Callage (TLLG).

Client Tionscadal Éireann Project Ireland 2040

IDOM

Consultant



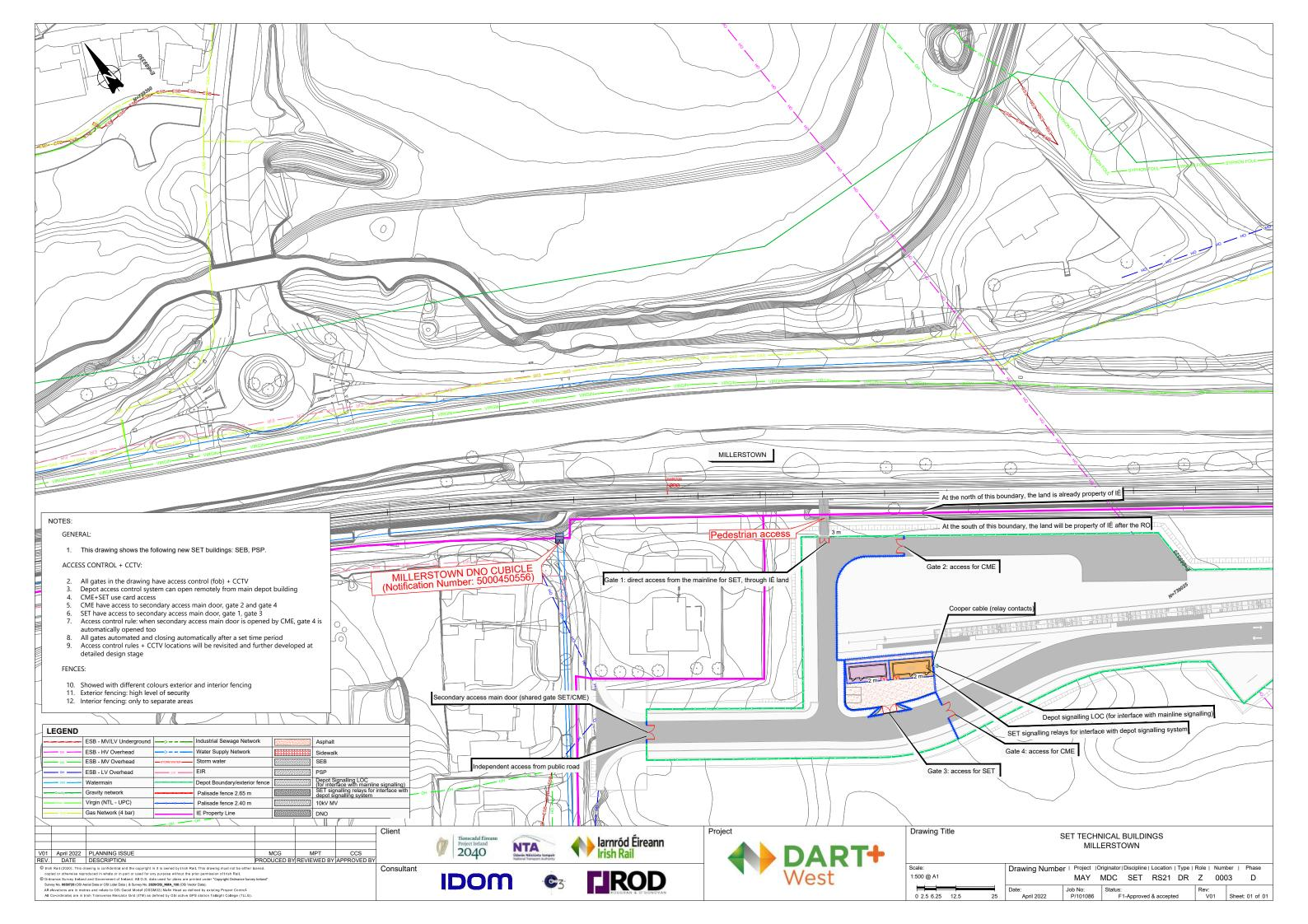


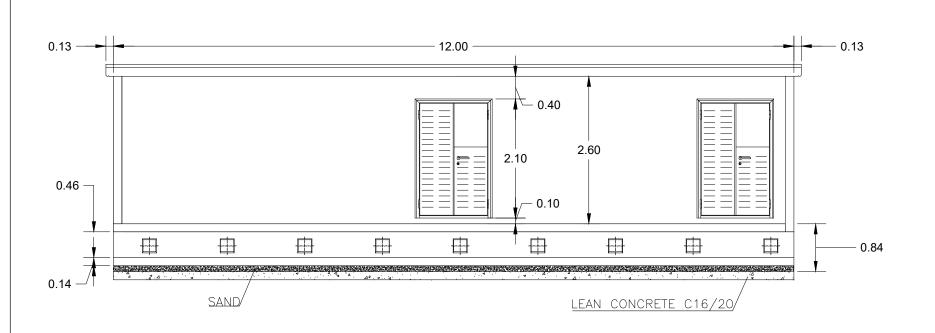


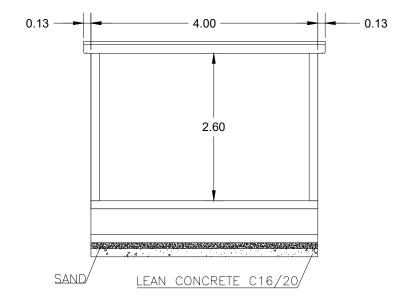
		Drawing Title

SET TECHNICAL BUILDINGS
DEPOT ENTRANCE
CCE COMPOUND BUILDINGS DETAIL

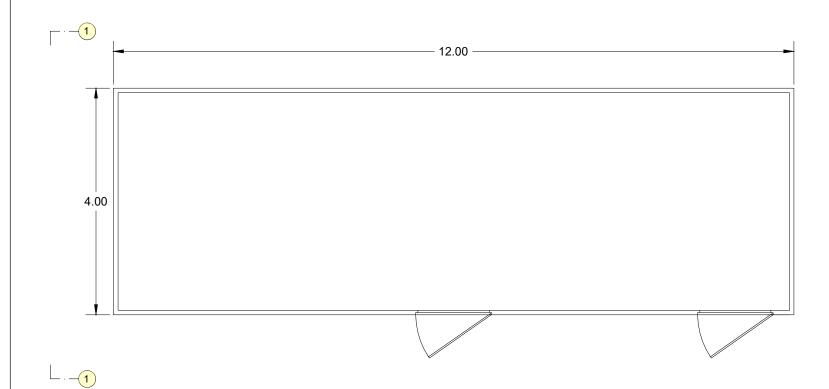
ı	GOL GOMI GOLD BOLDINGS BELLINE										
	Scale:	Drawing Numbe	r   Project	Originator	Discipline	Location	Type	Role	Numbe	er	Phase
	1:100 @ A3	_	MAY	MDC	SET	ROUT	DR	Z	0010	)	D
	0 0.5 1.25 2.5 5	Date: April 2022	Job No: P/101086	Status:	1-Approved	d & accept	ed	Rev:	)1	Sheet	: 01 of







VIEW 1'-1'



Client

## SEB BUILDING

V01 April 2022 PLANNING ISSUE MCG MPT CCS

REV. DATE DESCRIPTION PRODUCED BY REVIEWED BY APPROVED BY

© Irish Rail (2020). This drawing is confidential and the copyright in it is owned by Irish Rail. This drawing must not be either loaned, copied or otherwise reproduced in whole or in part or used for any purpose without the price permission of Irish Rail.

O'cridinates Survey Irieland and Government of Irishand. All D.S. data used for pilans are princted under Copyright Ordinance Survey Irieland Government of Irishand. All D.S. and used for pilans are princted under Copyright Ordinance Survey Irieland and artislate to SIG Good Model (DSMOSA) Mail Head as defined by waisting Project Control.

All Co-cridinates are in Irish Transverse Mercator Grid (ITM) as defined by OSI active GPS station Tallaght (Cellage (TLLS)).

FRONT VIEW

PLANT VIEW

Tionscadal Éireann Project Ireland 2040

IDOM

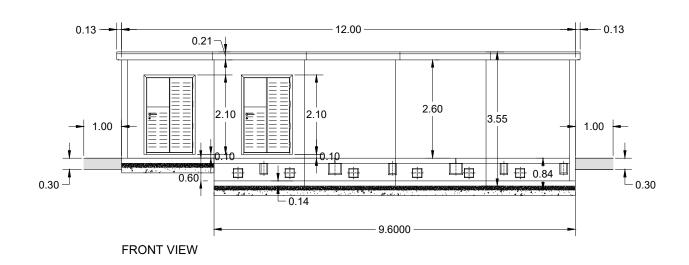


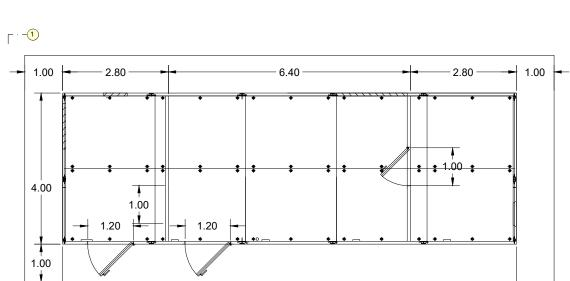


LROD

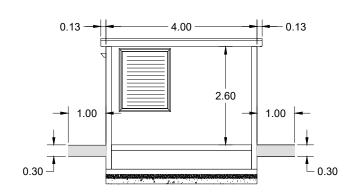


	Drawing Title SET TECHNICAL BUILDINGS MILLERSTOWN BUILDINGS DETAIL										
8	Scale: Drawing Number   Project   Originator   Discipline   Location   Type   Role   Number   Phase										
'	1:15@ A3	MAY MDC SET RS21 DR Z 0010									
	0 0.1875 0.375 0.750	Date: April 2022	Job No: P/101086	Status: F1-Ap	proved & acc	epted	Rev: V01	Sheet: 01 of 02			

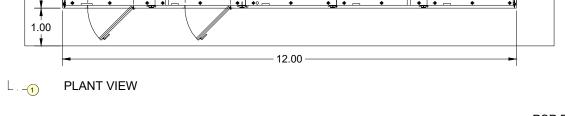




**PSP BUILDING** 



VIEW 1'-1'



						Client						Project	
							(A)	Tionscadal Éireann		A	larnród Éireann	,	
							10	Project Ireland	NTA	40.	Idrnrod Eireann		
/01	April 2022	PLANNING ISSUE	MCG	MPT	ccs		1	2040	Octante Naticionta fompair		Irish Rail		
EV.	DATE	DESCRIPTION	PRODUCED BY	REVIEWED BY	APPROVED BY		-	10.404.00	National Transport Authority	27.00	III SITTAGII		LAR
🕽 Irish	Rail (2020). This d	trawing is confidential and the copyright in it is owned by Irish Rail. This drawing must not be eith	er loaned,			Consultant							
copi	ed or otherwise repr	roduced in whole or in part or used for any purpose without the prior permission of Irish Rail.					- In a		1				11/00+
		d and Government of Ireland. All O.S. data used for plans are printed under "Copyright Ordnance Su	urvey Ireland"						- C 7				VVASI
		serial Data or OSI Lidar Data ) & Survey No. 2020/OSi_NMA_180 (OSi Vector Data).						DUI:	95				VVCSC

Prawing Title

SET TECHNICAL BUILDINGS
MILLERSTOWN BUILDINGS DETAIL

Scale:

1:100 @ A3

Drawing Number | Project | Originator | Discipline | Location | Type | Role | Number | Phase
MAY MDC SET RS21 DR Z 0010 D

Date:
April 2022 | Job No:
P/101086 | F1-Approved & accepted | V01 | Sheet: 02 of 02